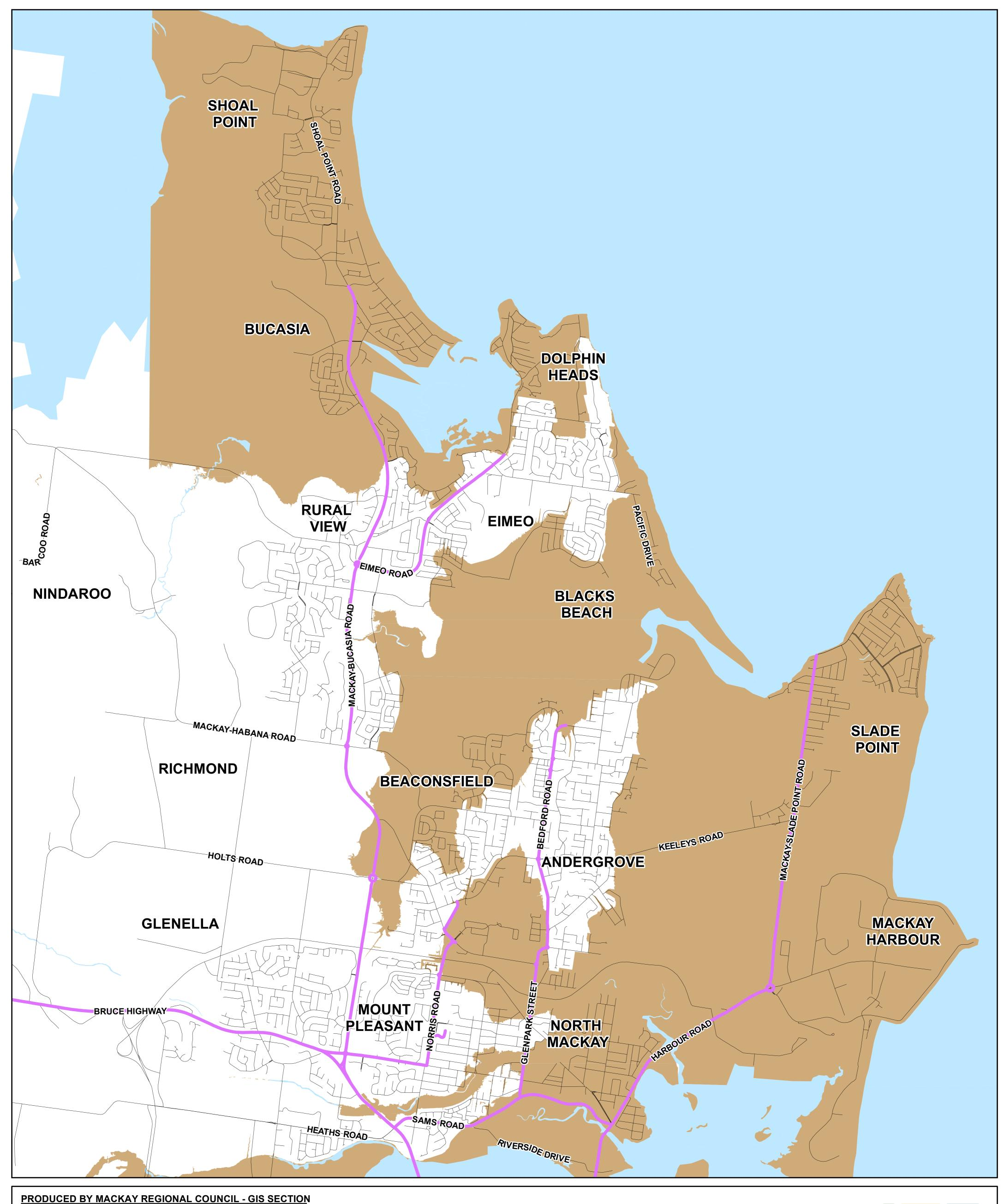
# STORM SURGE INUNDATION

EVACUATION ZONE: BROWN (Up to 3m > HAT)



Based on Cadastral Data provided with the permission of the Department of Natural Resources, Mines and Energy (DNRME).

## CURRENT AS AT MARCH 2021

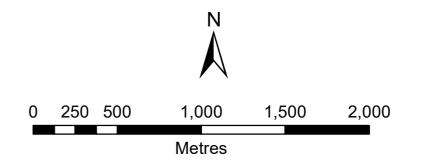
While every care is taken to ensure the accuracy of this data, the Department of Natural Resources and Mines and Mackay Regional Council give no warranty in relation to the data (including accuracy, reliability, completeness or suitability) and accepts no liability (including without limitation, liability in negligence) for all expenses, losses, damages (including indirect or consequential damage) and costs which you might incur as a result of the data being inaccurate or incomplete in any way and for any reason.

## MACKAY URBAN NORTH

**Above Evacuation Zone** 

Evacuation Routes

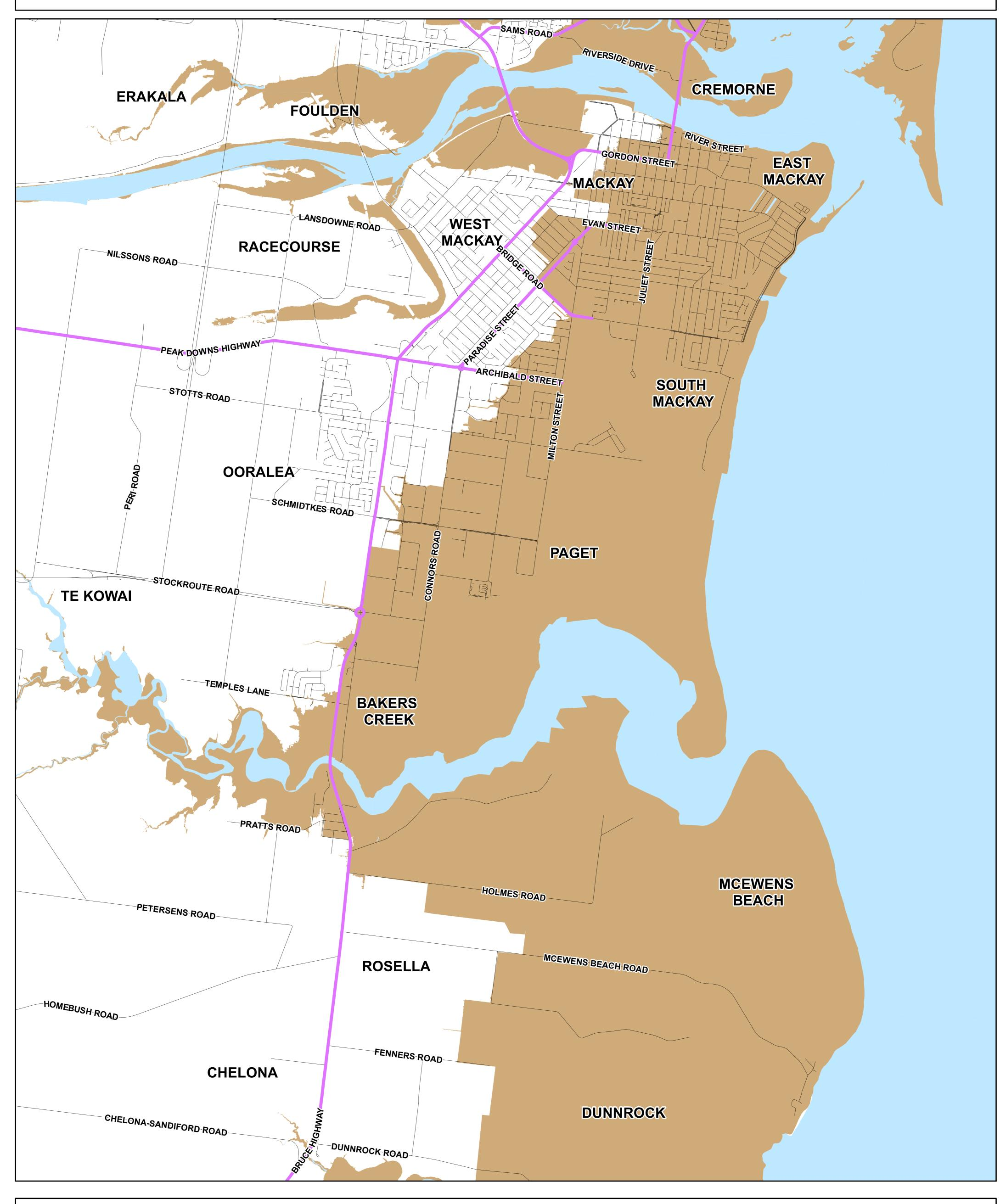
Evacuation Zone





# STORM SURGE INUNDATION

EVACUATION ZONE: BROWN (Up to 3m > HAT)



## PRODUCED BY MACKAY REGIONAL COUNCIL - GIS SECTION

Based on Cadastral Data provided with the permission of the Department of Natural Resources, Mines and Energy (DNRME).

## CURRENT AS AT MARCH 2021

While every care is taken to ensure the accuracy of this data, the Department of Natural Resources and Mines and Mackay Regional Council give no warranty in relation to the data (including accuracy, reliability, completeness or suitability) and accepts no liability (including without limitation, liability in negligence) for all expenses, losses, damages (including indirect or consequential damage) and costs which you might incur as a result of the data being inaccurate or incomplete in any way and for any reason.

## **MACKAY URBAN SOUTH**

**Above Evacuation Zone** 

Evacuation Routes

Evacuation Zone

